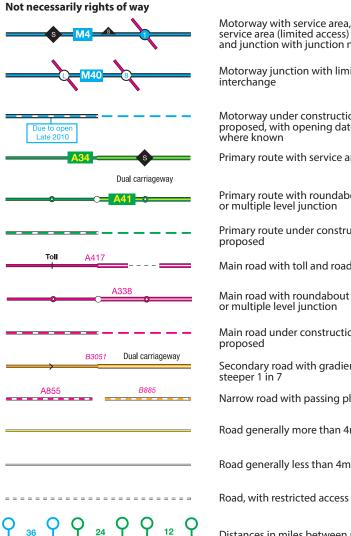
Digimap for Schools

(1)



1:250 000 Scale **Road Map Series**

ROADS



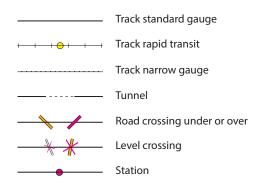
service area (limited access) and junction with junction number	
Motorway junction with limited interchange	
Motorway under construction, proposed, with opening date where known	
Primary route with service area	
Primary route with roundabouts or multiple level junction	
Primary route under construction, proposed	
Main road with toll and road tunnel	
Main road with roundabout or multiple level junction	
Main road under construction proposed	
Secondary road with gradient steeper 1 in 7	
Narrow road with passing places	
Road generally more than 4m wide	
Road generally less than 4m wide	
Road, with restricted access	
Distances in miles between markers	
s no evidence of the existence of	

The representation on this map of a road is a right of way

PRIMARY ROUTES

These form a network of recommended through routes which complement the motorway system. Selected places of major traffic importance are known as Primary Route Destinations and are shown on this map thus **OXFORD**.

RAILWAYS

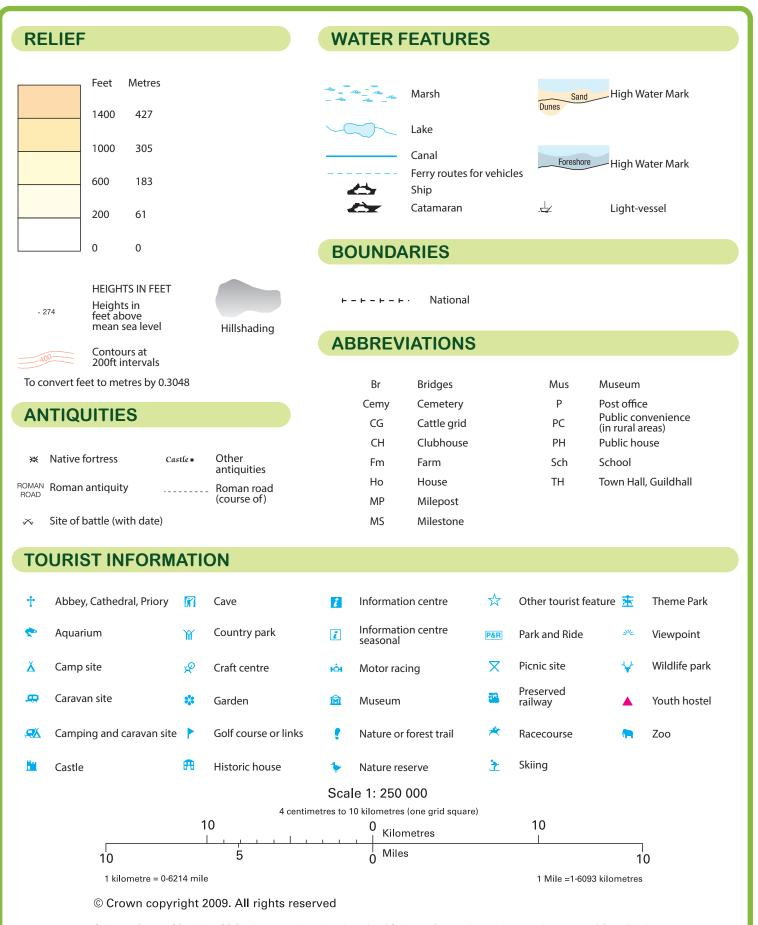


LAND FEATURES

	Buildings
	Wood
ΛĨ	Lighthouse (in use and disused)
Δ	Radio or TV mast
¥	Wind generator
Ridgeway	
	National Trail - Long Distance Route - Long Distance Path
Ϋ́	Windmill
	Landmark
\oplus	Aerodrome with customs facilities
+	Aerodrome without customs facilities
(\mathbb{H})	Heliport
. 6	Public telephone
	Motoring organisation telephone
+	Intersection, latitude & longitude at 30' intervals (not shown where it can be confused with important detail)

Digimap for Schools

$\sim I_{\rm eff} \sim 10^{-1}$



Ordnance Survey, OS and the OS Symbol are registered trademarks of Ordnance Survey, the national mapping agency of Great Britain. Reproduction in whole or in part by any means is prohibited without the prior written permission of Ordnance Survey.